

UNIVERSITY OF CAMBRIDGE INTERNATIONAL EXAMINATIONS General Certificate of Education Ordinary Level

READ THESE	INSTRUCTIONS FIRST		
No Additional M	laterials are required.		
SFECIIVIEN PA	FER	1 hour 3	30 minutes
SPECIMEN PA			
Paper 2 The E	nvironment of Pakistan	For Examination	from 2009
PAKISTAN ST	UDIES		2059/02
CENTRE NUMBER		CANDIDATE NUMBER	
CANDIDATE NAME			

Write your Centre number, candidate number and name in the spaces provided.

Write in dark blue or black pen.

Do not use staples, paper clips, highlighters, glue or correction fluid.

Answer any three questions.

Sketch maps and diagrams may be drawn whenever they serve to illustrate an answer.

The Insert contains Photograph A for question 2 (a) and Photograph B for question 4 (c).

At the end of the examination, fasten all your work securely together.

The number of marks is given in brackets [] at the end of each question or part question.

This document consists of 21 printed pages and 1 blank page.

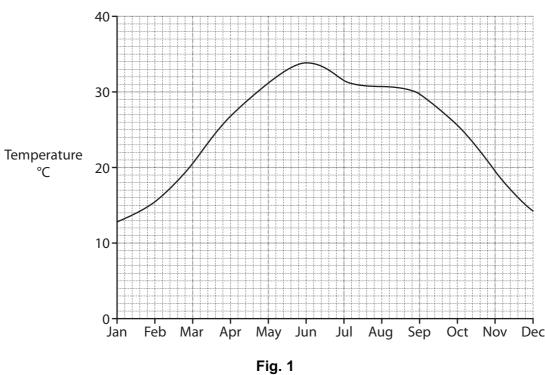


[Turn over

The Environment of Pakistan

(a) Study Fig. 1, a temperature graph for Lahore. 1

Temperature of Lahore



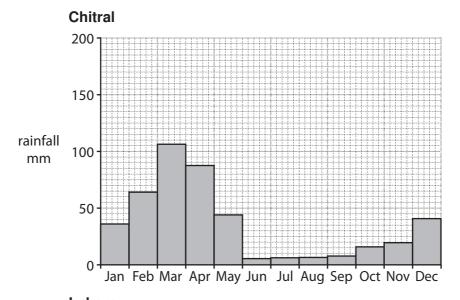
(i)	Describe the pattern of temperature through the year at Lahore.

[3]

	(ii)	Explain why heavy rain falls during the monsoon season.	
			[3]
(b)		dy Fig. 2 (opposite page), rainfall charts for Chitral and Lahore.	
	Coı	mpare the amounts of rainfall for Chitral and Lahore	
	A B	from January to May from June to September.	
	Α.		
			· • • • •
	В.		
			[4]
(c)	(i)	In which months do western depressions bring rainfall to Pakistan?	
			[1]
	(ii)	Which of the cities in Fig. 2 receives more rainfall from these wester depressions?	rn
			[1]

	(iii)	Explain why western depressions cause rainfall in Pakistan.	
		[3]
(d)	Exp	olain how topography and drainage cause problems for farming in Balochistan.	
		[4	4]

Rainfall of Chitral and Lahore



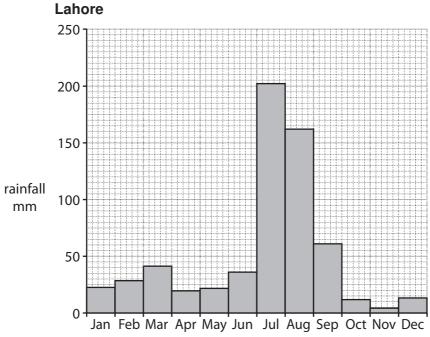


Fig. 2

(e) Read Fig. 3, an extract from a magazine.

Most farmers in Balochistan do not have access to water from the River Indus. There are many small rivers that flow into shallow lakes but they are dry for most of the year. These small rivers can provide some water for irrigation. Other sources of water are underground, and some water flows in tunnels from the mountains.

Irrigation News

Fig. 3

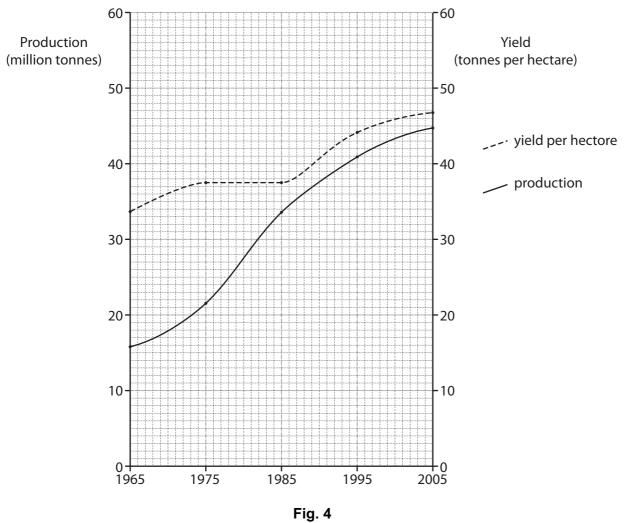
Describe the irrigation methods that can be used by farmers in Balochistan and comment on the success of such schemes for increasing farming output.
[6]

[Total: 25]

(a)	Study Photograph A (Insert) showing a crop of sugar cane.		
	(i)	Describe the appearance of this crop.	
		[2]	
	(ii)	Explain how the growth can be improved by	
		A irrigationB fertilisers.	
		Α	
		В	
		[4]	
(b)	Exp	plain how this crop is processed.	

2

(c) Study Fig. 4, a graph of sugar cane production.



. .9. .

- (i) What was the increase from 1965 to 2005 in
 - A production?
 - **B** yield per hectare?

A _____

B ______[2]

(ii) Name an area of high sugar cane production.

[1]

(d) Study the list of factors below which affect agricultural development:

mechanisation land consolidation transport improvements
finanaical loans education telecommunication new seed variaties

(i)	Choose three of these factors and for each explain how it increases production of sugar and other agricultural products.
	1
	2
	3
	[6]
(ii)	Explain why it is important to increase the production of sugar and other agricultural products in Pakistan.
	[4]
	[Total: 25]

3 (a) Study Fig. 5, a map of Pakistan.

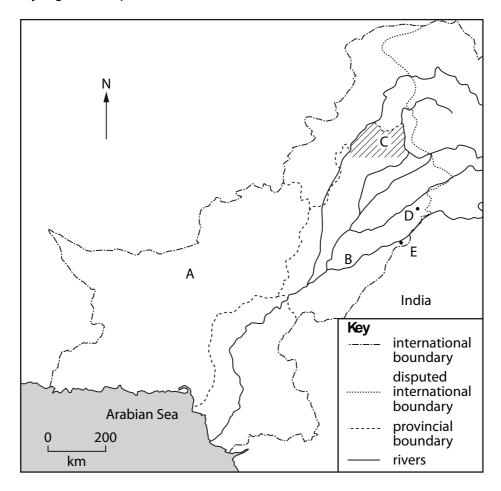


Fig. 5

			province	
(

A _____

(ii) Name the river B.

В

(iii) Name the plateau C.

C _____[3]

(b) Name the two main centres of production of surgical instruments at D and E.

[2]

(c)	(i)	Give two examples of a small-scale or cottage industry.		
		[1]		
	(ii)	Using your answers to (c) (i) , explain what is meant by a small-scale or cottage industry.		
		[4]		
(d)	sca	plain how government organisations help and promote the development of small- le industries.		
		[5]		

(e) Study Fig. 6, a map of air routes in Pakistan.

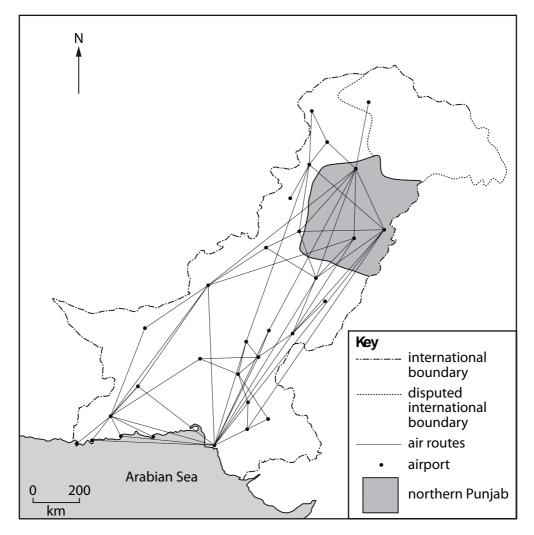


Fig. 6

(i) Name **two** major airports in the northern Punjab shown on the map.

	1	2	[2]
(ii)	Describ	be the distribution of air routes from the northern Punjab.	
			FO1

(iii)	Explain the advantages and disadvantages of using air transport in the northern Punjab.
	[5]

[Total: 25]

4 (a) Study Fig. 7, a pie chart showing the sources of energy supply.

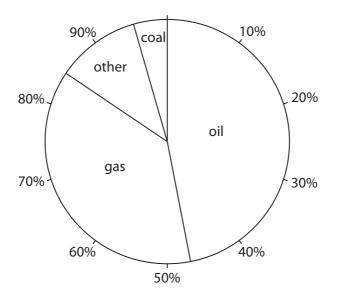


Fig. 7

(1)	Name the two largest sources of energy.		
	12		[1]
(ii)	What percentage of energy comes from oi	11?	
			[1]
(iii)	Name two other sources not named on the	e pie chart.	
	12		[2]
(iv)	Why does coal only supply 4% of the ener	gy supply in Pakistan?	
			[3]

(b) Study Fig. 8, a map of Pakistan.

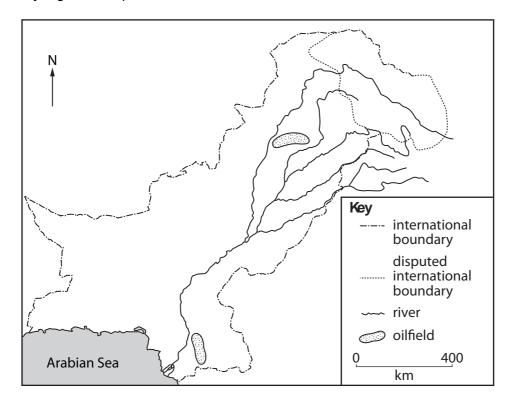


Fig. 8

(1)	Describe the location of the two main oil fleids snown on the map.	
		[2
(ii)	What is crude oil?	
		[1]
(iii)	Why does Pakistan import most of its oil?	
		[2

(c)	Stu	dy Photograph B (Insert), a gas extraction unit at Nautheh in the Potwar Plateau.
	(i)	With reference to Photograph B, explain why natural gas is an easy fuel to extract.

[3]

(ii) Study Fig. 9, an advertisement for natural gas.



Fig. 9

	Suggest why this advertisement states that natural gas is 'A cheap fuel. Easy to use.'
	[4]
(d)	Explain the advantages and disadvantages of developing nuclear power.
	[6]

[Total: 25]

5 (a) Study Fig. 10, a bar chart showing population change from 1951 to 2001.

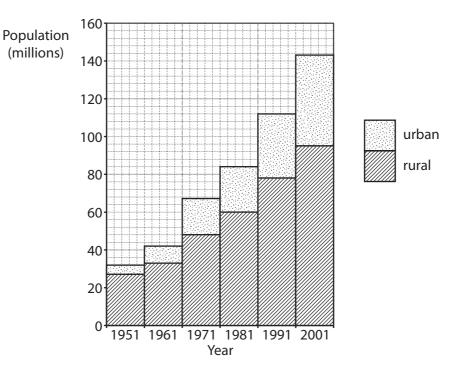


Fig. 10

(i)	What was the total population in 2001?	
		[1]
(ii)	By how much did the total population increase from 1951 to 2001?	
		[1]
(iii)	Compare the increase in the urban and rural areas.	
		[3]

(b)	Explain the causes of the population increase in Pakistan since 1991.
	[5]
(c)	Describe the effects of population growth on the economy and development of Pakistan.
	[6]

(d) Study Fig. 11, a bar chart showing employment and unemployment in 2004.

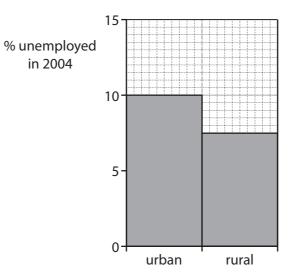


Fig. 11

(1)	What percentage of people were unemployed in urban areas?	
		[1]
(ii)	Why are many people unemployed in cities?	
		[5]

(iii)	Suggest why the real number of people unemployed in rural areas may be higher than the figures recorded.
	[3]
	[Total: 25]

BLANK PAGE

Copyright Acknowledgements:

Question 2 Photograph A © UCLES. Estate of Roland Strutt. Question 4 Photograph B © UCLES. Estate of Roland Strutt.

Permission to reproduce items where third-party owned material protected by copyright is included has been sought and cleared where possible. Every reasonable effort has been made by the publisher (UCLES) to trace copyright holders, but if any items requiring clearance have unwittingly been included, the publisher will be pleased to make amends at the earliest possible opportunity.

University of Cambridge International Examinations is part of the Cambridge Assessment Group. Cambridge Assessment is the brand name of University of Cambridge Local Examinations Syndicate (UCLES), which is itself a department of the University of Cambridge.